
New Haven-Hartford-Springfield Rail Project Gateway to New England



Public Hearing June 2012


New Haven-Hartford-Springfield Rail Corridor

- Glory Days: 1925-1955
 - 22 trains/day in 1947
 - Bankers Ltd 3-hour service to NYC
 - Sleeper, parlor & grill cars on most trains
 - Connections to Boston, Albany & Montreal
 - Overnight to NYC, Pittsburgh & Washington



- 6 daily round-trip Amtrak trains
 - 4 round-trip shuttles between New Haven and Springfield
 - Only 2 roundtrip trains (including the Vermonter) operate directly south of New Haven







NHHS Rail Program Recap

Program Goals:

- Enhanced regional rail service that accommodates both commuter and intercity travel
- Frequent service in the peak hours
- Seamless connections to Amtrak & Metro North
- Continued growth in local freight rail service

Long Term Vision

- 25 Round Trip Trains
- Additional connections to Boston, and Montreal
- 30 minute, bi-directional, peak hour service
- Hourly off-peak service

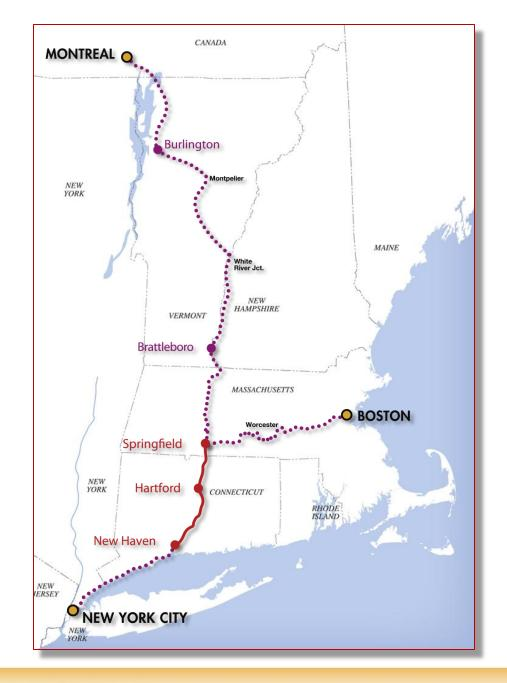
Start-up Service – 2016

- 17 Round Trip Trains
- 45 minute frequency in the peak hour, hourly off-peak
- Bi-directional service south of Hartford





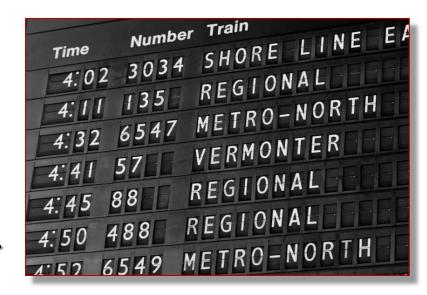
Regional Vision





Making Connections

- Grand Central, Penn Station or Boston
 - Acela trains to NYP/BOS
 - Metro-North trains to Grand Central Terminal
- Expanded Service to Massachusetts/VT
 - Knowledge Corridor to Greenfield
 - Boston-Springfield-NHV-NYP via the Inland Route)
- Bus Shuttle to Bradley Airport at Windsor Locks
- Transfer to/from New Britain Busway at Hartford & Future Newington Station & West Hartford





The Rail Corridor

First Trains: 1844

Length: 62 miles

Tracks

23.3 miles of double track

38.7 miles of single track

Bridges &Culverts: 180

Hartford Viaduct

Connecticut River

At-Grade Crossings: 38 public

Current Stations:

New Haven; Wallingford;
 Meriden; Berlin; Hartford;
 Windsor; Windsor Locks;
 Springfield



Program Scope: Modernizing the Infrastructure & Service

- 1. Track & signal improvements over 44.5 miles
- 2. Upgrades to 180 bridges and drainage structures to accommodate double tracking
- 3. 38 At-grade crossing upgrades to enhance safety
- 4. Station enhancements & future new stations
- 5. New train equipment





Current Funding Status

- Preliminary Program Cost: \$647 million
 - Does not include: new stations; new trains; Upgrades to the Connecticut River
 Bridge or Hartford Viaduct
- ► Funding Awards & Bond Proceeds Available to Date: \$471 million
 - Meriden-Berlin: \$40 million in Federal funding
 - New Haven-Hartford: \$121 million in Federal funding
 - Hartford-Springfield: \$30 million in Federal Funding
 - State Funding: \$280 million in bond authority
- Additional Annual Funding Opportunities
 - Additional FRA funding under the HSR funding program
 - Other funding sources: FTA for new stations and regional trains



- Work has Been Phased To Match Funding Availability
 - FRA awarding grants as funding becomes available
 - Each grant requires projects with Independent Utility

Current Phases

Phase 1: Meriden-Newington (ARRA: obligated)

Phase 2: New Haven-Hartford (FY 2010: awarded)

Phase 3A: Hartford-Windsor (ARRA: obligated)

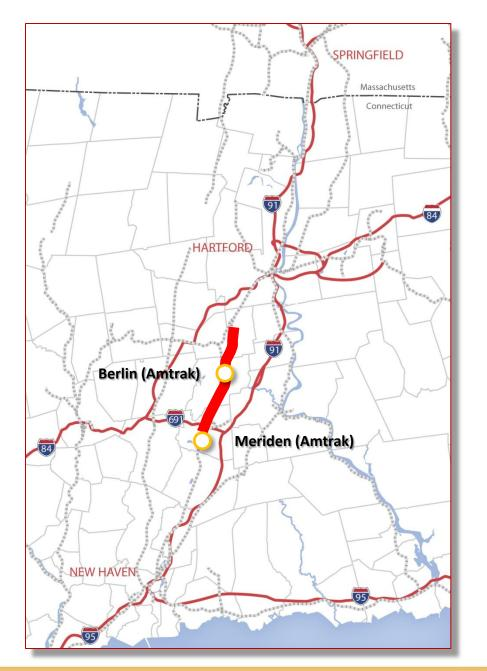
Phase 3B: Windsor-Springfield (unfunded)

Phase 4: Regional Rail Upgrades (unfunded)

Phase 5: Ongoing State-of-good-repair Upgrades (unfunded)

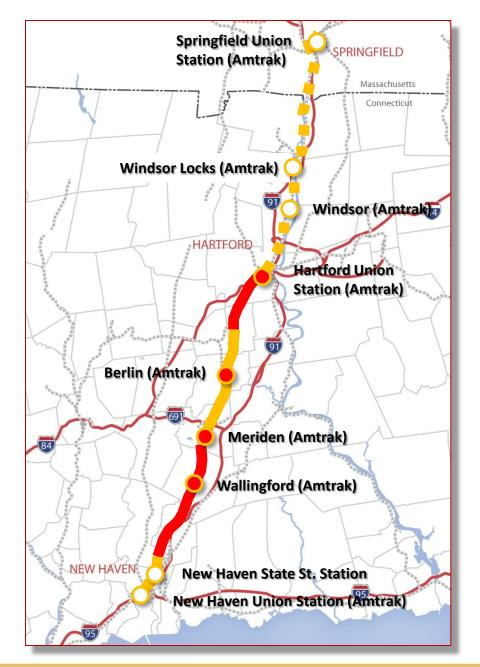


- Phase 1: Meriden-Newington
 - Adds 10.2 miles of second track between Meriden and Newington
 - Cost: \$60 million
 - \$40 million Federal;
 - \$20 million State)
 - Funding fully obligated



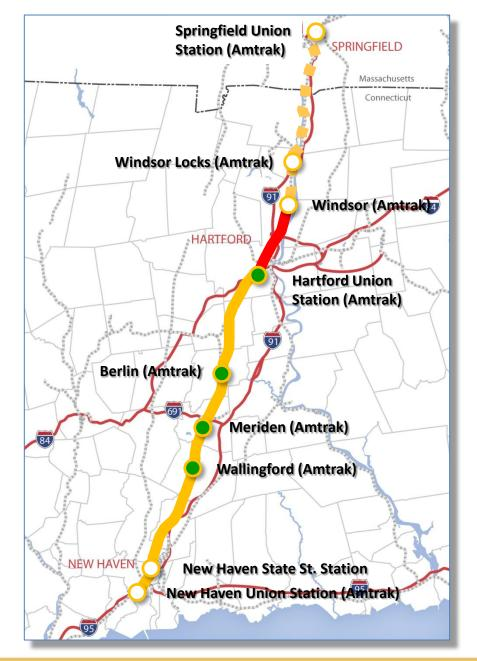


- Phase 2: New Haven-Hartford
 - Adds all new track, signal, bridge and station infrastructure for additional service between New Haven and Hartford
 - Adds new service during peak morning/evening rush hour
 - Cost: \$262 million
 - \$121 Federal
 - \$141 State
 - Funding Awarded, Awaiting Obligation

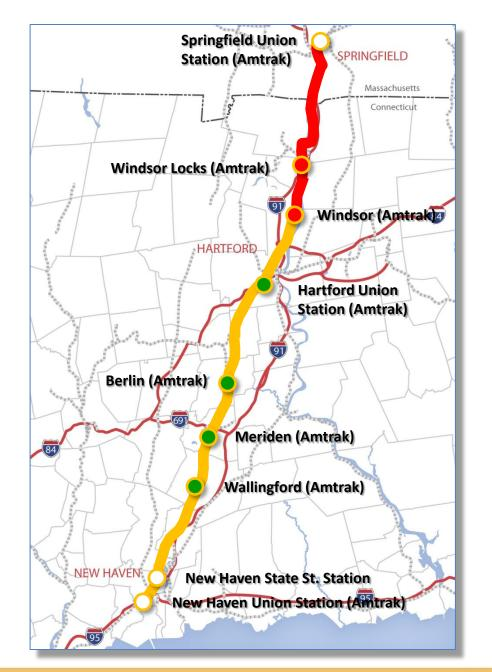




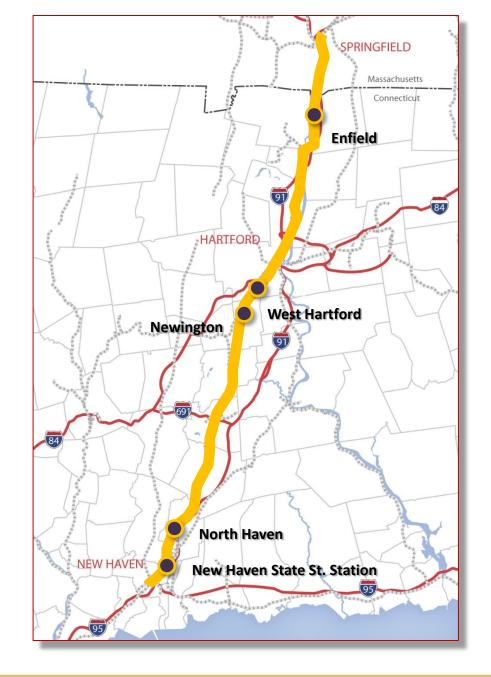
- Phase 3A: Hartford-Windsor
 - 7.5 miles of double track/sidings
 - Structure repairs
 - New signal system/PTC extending from Hartford to Springfield
 - 9 at-grade crossing upgrades
 - New interlocking
 - Cost: \$43 million
 - Federal: \$30 million
 - State: \$13 million
 - Funding fully obligated



- Phase 3B: Windsor-Springfield
 - Complete double track/sidings to Springfield
 - Structure repairs
 - Station Upgrades at Windsor and Windsor Locks
 - Upgrade remaining at-grade crossings
 - New interlockings
 - Efforts underway to secure funding

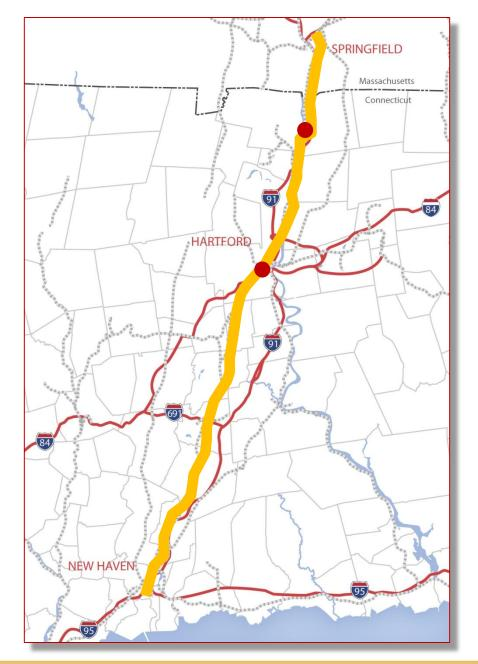


- Phase 4: Regional Rail Upgrades
 - Constructs four new NHHS stations (North Haven; Newington; West Hartford; Enfield) and adds a platform to the State St. Station
 - New train equipment
 - Efforts underway to secure FTA funding





- Phase 5: Ongoing Stateof-Good-Repair Program
 - Repair Hartford Viaduct and Connecticut River Bridge
 - Upgrade other structures and facilities as required





Why Make the Investment?

- Fast, Convenient Regional Transportation
 - Connects/integrates regional transportation across New England
 - More frequent service
 - Faster service
- Creates Engine For Local Economic& Station Area Development
 - Construction-related & long-term job growth
 - Provides the connections to livable communities along the rail line



- Metro North Shoreline Fast
- Amtrak Local bus services
- Busway Bradley International Airport



Proactive Public Involvement Process

Regular Stakeholder Meetings

- Towns
- Adjacent property owners
- Institutional stakeholders

Continuous Public Outreach

- Up-to-date, interactive website
 - www.nhhsrail.com
 - Project updates
 - Project specific issues: crossings; stations
 - Newsletter & Email blasts
 - Submit comments
 - Multi-lingual information
 - Links to social media sites Facebook and Twitter

At Your Service

 CT staff/PMT available for questions, updates, heads-up, complaints



Environmental Assessment/Environmental Impact Evaluation

- A decision-making document required under the National Environmental Policy Act (NEPA) for any federally-funded projects
- Also required under the Connecticut Environmental Policy Act (CEPA) for state-funded projects
- Lead Agency
 - Federal Railroad Administration
- Sponsoring Agency
 - Connecticut Department of Transportation
- Along with Cooperation from Federal Transit Administration

Topics Analyzed

- Purpose and Need
- Alternatives Evaluation
- Affected Environment and Environmental Consequences
 - Physical Includes Air Quality, Noise & Vibration, Visual/Aesthetics
 - Ecological Systems
 Includes Wetlands, Floodplains, Threatened and Endangered
 Species (only some of the topics)
 - Human
 Includes Socio-economic, Transportation & Traffic,
 Environmental Justice,
 Cultural Resources (among other topics)

Key Issues

- Wetland Impacts & Floodplains
 - Will require permitting/mitigation
- Noise Impacts
 - Train horn noise at grade crossings and stations will not be louder, but will be more frequent (can be mitigated with the use of Quiet Zones)
- Endangered Species
 - Potentially occurring in the study corridor. If found, any mitigation requirements made through coordination with CT DEEP, OPM, and US Fish & Wildlife.
- Traffic Issues
 - Mitigation through signal timing and phasing, turning lanes, potential intersection improvements near stations, and review of at-grade crossings to determine any potential closures



Key Issues

- Property Acquisitions
 - 16 full and 11 partial property acquisitions in the vicinity of the stations.
 - Potential for minimal ROW expansion may result in small acquisitions adjacent to tracks.
 - 2 full and 2 partial property acquisitions for Armory Street site (Springfield Layover and Maintenance).
- Cultural Resources
 - Entire corridor eligible for National Register of Historic Places.
 - Potential impacts and mitigation will be evaluated under a Programmatic Agreement.
- Secondary and Cumulative Impacts
 - Generally beneficial due to induced development.
 - Potential traffic congestion to be mitigated with traffic signal and intersection improvements.

Key Issues

- Prime Farmlands and Farmlands of Statewide Importance
 - Potential of approximately 4 acres of impact along the 62 mile corridor (can be mitigated through application of the Farmland Conversion Impact Rating Form and compensatory mitigation)
- Safety and Security
 - Increased Passenger Train Frequency and Speed Grade crossings will be improved with supplemental safety devices.
- Construction Impacts
 - Temporary impacts including train speed restrictions, noise, air quality, water quality, disposal of construction waste, contaminated soils, and utility impacts.
 Mitigation incorporating Best Management Practices, maintenance of traffic, and compliance with required permits.

Near-Term Schedule

- 1. EA/EIE under public review (45 day comment period) until June 22nd
- 2. Public Hearings being held during comment period
- 3. Review comments received and prepare responses to be included in final environmental document
- 4. Submit Final document to FRA/FTA.

 Anticipate a Finding of No Significant Impact
 (FONSI) in July 2012

NOTE: Completion of the NEPA/CEPA process required for obligation of federal funding and advancing the project design and construction



Near-Term Schedule (Continued)

2012: Complete Preliminary Engineering

2012: Start Final Design

2012: Begin Advance Signal Relocation

2013: Complete Design/Submit Permits

2013: Begin Construction on Grade

Crossings, Interlockings, and

Track Realignment

2014: Begin Construction on Bridges,

Culverts, Signals, Stations, and

Track

2016: Complete Construction and

Launch Service



Comments can be submitted via www.nhhsrail.com

NHHS Project Contacts

- John Bernick, CT DOT
 Connecticut Department of Transportation,
 Office of Design, Room 3401 NWA
 2800 Berlin Turnpike Newington CT 06131-7546
 (860) 594-3304
- Mark Alexander, CT DOT
 Connecticut Department of Transportation,
 Office of Environmental Planning, Room 2150 NE 2800 Berlin Turnpike Newington CT 06131-7546 (860) 594-2931